# Urban form impact on the energy and water budget

# **Research Goals**

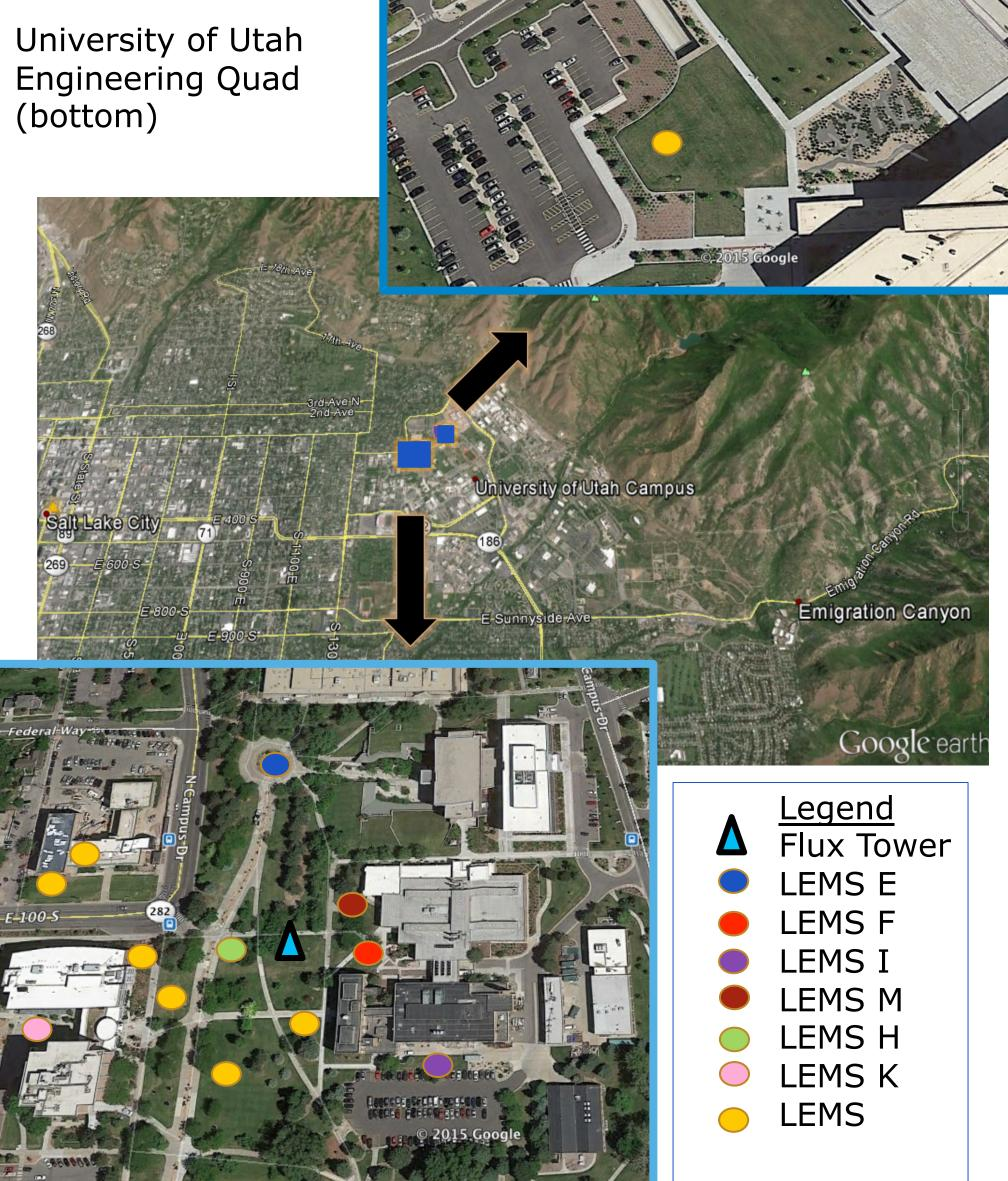
How does urban form impact water and energy use?

- Collect local energy measurements across campus
- Analyze energy and water budget data for spatial variability and the signature of different types of land cover
- Create a QUIC City builder model of the area  $\bullet$ with tree and building dimensions

## **Study Site**

USTAR/Molecular Biology Building Domain (top)

Salt Lake City, UT (middle)



Heather King Research Mentors: Eric Pardyjak, Rob Stoll University of Utah, Salt Lake City

## **Research Methods**

### Water Budget

Precipitation = Infiltration + Runoff + Evaporation

### **Energy Budget**

Net Radiation = Sensible Heat Flux + Latent Heat Flux + Ground Heat Flux



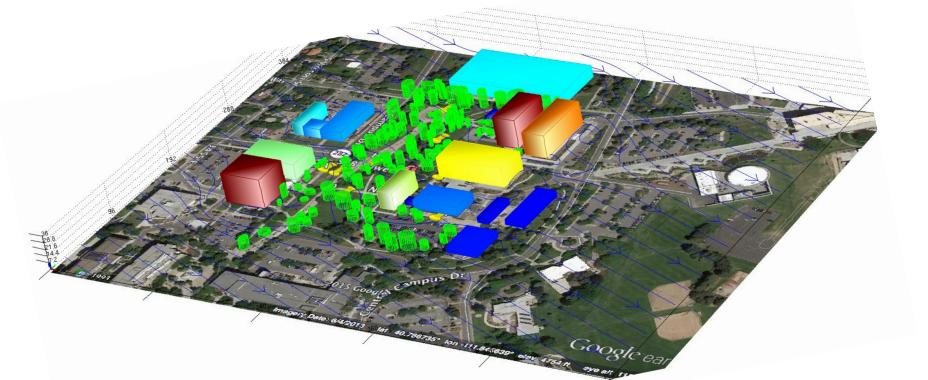
Figure 3: Local Energy **Measurement Station** 

Install 13 Local Energy Measurement Stations (LEMS) which are small weather stations built with an open source Arduino microcontroller, to record data every 10 seconds

- Wind speed and direction (Davis Anemometer)
- Infrared ground temp. (TN9)
- Humidity and air temp. (SHT 15)
- Temp. inside box (BMP 085)
- Solar radiation (Licor LI200)
- 2 soil moisture and temp. probes (Decagon 5TM)


Install flux tower to record turbulence fluxes of heat, moisture and momentum, and direct measurements of soil heat

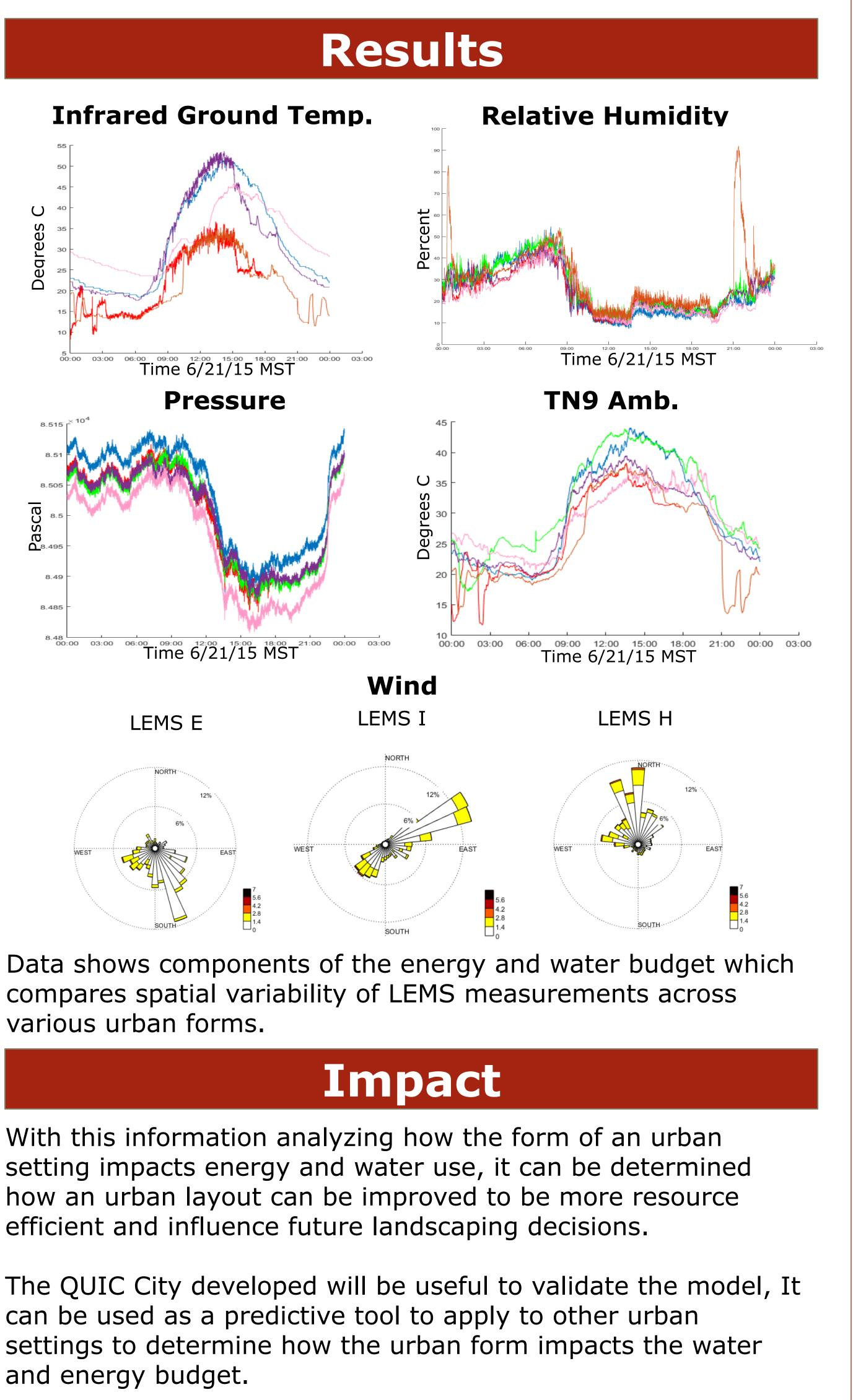
Collect surrounding tree and building dimensions with an impulse 200 laser rangefinder and create a computerized QUIC City Builder Model











compares spatial variability of LEMS measurements across various urban forms.

With this information analyzing how the form of an urban setting impacts energy and water use, it can be determined how an urban layout can be improved to be more resource efficient and influence future landscaping decisions.

can be used as a predictive tool to apply to other urban and energy budget.